# Update to Mineral Reporting Guidelines and Confidentiality discussion



Helen Degeling 18<sup>th</sup> Sept 2019



- Mineral Reporting Guidelines
  - Updated guidelines and data templates released in July 2019
  - Mandatory from July 2020
- Limited term data confidentiality
  - Currently life of tenure
  - Earlier this year proposed 2 year confidentiality for exploration data

## Reporting Guidelines - Timeline

#### **New Draft Reporting Guideline**

- Improved specifications
- Reduced report body
- Applied industry standards and best practice for data management
- Developed submission templates

2016



#### **Engagement**

- ♦ Internal Consultation
- ♦ Industry Consultation
- ♦ Incorporate feedback

5050

#### **Final Reporting Guideline**

- Consideration of feedback
- Testing template compatibility
- Draft and finalise guideline
- Finalise submission templates

#### **Reporting Guideline Published**

- Preserved "current state"
- Clarified Regulation
- Digital lodgement Production/Reserves
- Limited report types

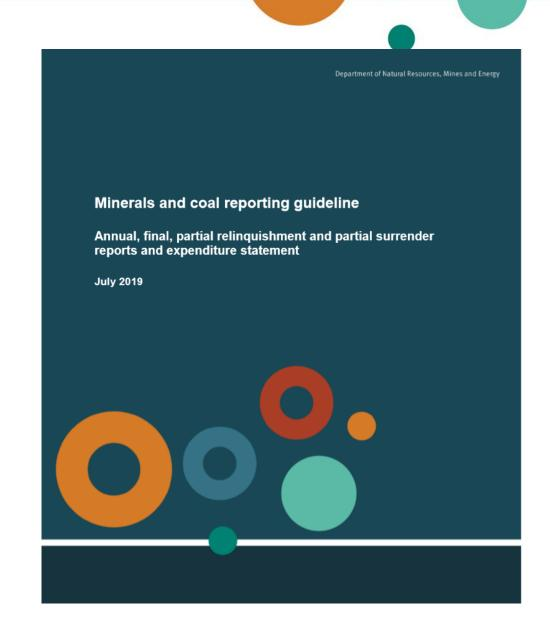
## Reporting Guidelines - Data Templates

- Data templates developed in Excel
- Simple instructions, template dictionary

- 4	В	С	D	E	F	G	н	l I	J	K	
1	DRILLHOLE_ID	STATION_MD	INCLINATION	AZIMUTH	SURTET_TTPE	SURTET_COMPANT_BA_II	SURTET_START_DATE	SURPET_EMD_DATE	DOG_LEG_SETERITT	06_LEG_SETERITT_OUOF	COMPUTE
2	H1000				H <b>05</b> 32	H <b>♦5</b> 33					
3	T	T	*	7	7	7	7	7			
4	VARCHAR2	NUMBER	NUMBER	NUMBER	VARCHAR2	VARCHARZ	DATE	DATE	NUMBER	VARCHAR2	VARC
5	255	10,5	10,5	10,5	40	40	DATE	DATE	10,5	40	4
6		METRES	DEGREES	DEGREES		-	DD-MMM-YYYY	DD-MMM-YYYY	-	-	
7	-	2	0	0		-	-	-	-	-	
*	DRILLHOLE ID: Unique name andfor number azzigned to the drillhole by the operator.	STATION MEASURED DEPTH: Depth measured along the drillhole from the depth reference datum to the survey station. It is mandatory to report this in metres.	vortical. O dogroos inclination is	azimo i H: The angle (in degrees) of clockwire departure from true north to the drillhole	REPORT SURVEY TYPE: Type of tool or equipment wed to acquire the directional survey (e.q. MWD, Gyrarcopic, Multirhot Camera etc).	ASSOCIATE ID: The company or entity that conducted the	SURVEY START DATE: Date the directional survey commenced. It is mandatory to report this in DD-MMM-YYYY format.	SURVEY END DATE: Date the directional rurvey war completed. It is mandatory to report this in DD-MMM-YYYY format.	DOGLEG SEVERITY: The rate of change in the wellbore inclination at the survey station.	DOGLEG SEVERITY OUOM: The ariginal unit of measure for the dog legseverity values.	COMPUTE METH Method wod to c attribute valuer Directional Surv Curvature, Minis Balanced Tange
10											
12											
13 14 15											1
15 16											
	TEMP	LATE_NOTES	VALIDATION _DICT	ONARY TENE	DRILLHOLE_SURVEY GEOCHEMISTY_DRILLH + : 1						

# What Data input: Geoscience data reporting guidelines

- Reporting using the guidelines is voluntary until the GSQ
   Open Data Portal is fully established at end calendar year
   2020
- The guidelines will become mandatory timed to align with technological readiness
- GSQ will provide regular updates of progress and key dates
- The guidelines seek to provide greater definition for reporting within the bounds of current regulation ("mandatory reporting")
- Some changes are proposed which may require regulation or policy change ("good industry practice")
- Industry feedback received to date noted. Some matters raised require regulatory change (which will be considered)




## Mineral Resources – Reg 13 (as revised 2013)

- · The activity report must contain the following—
- (a) a full technical summary of the authorised activities for the permit or licence carried out during the reporting period for the permit or licence, including—
  - (i) assay results; and
  - (ii) geological, geophysical, geochemical, drilling or remote sensing data, including maps showing the geophysical
  - and geochemical anomalies and prospects or mineralisation in the area; and
  - (iii) any three-dimensional models generated as part of exploration in the area;
- (b) a statement detailing whether the program of activities for the permit or licence was complied with during the reporting period, including details of, and reasons for, any failure to comply with the program;
- (c) a statement of the authorised activities proposed to be carried out under the permit or licence for the next reporting period for the permit or licence;
- (d) a statement and a map with cross-sections of any resources and reserves identified;
- (e) a description of any significant mineralisation identified and related geological or structural features;
- (f) an expenditure statement complying with section 14.

## FAQ: Geoscience data reporting guidelines

- Reporting templates:
- Allow us to clearly define what each field means
- Coal Log is an acceptable format
- Provide consistency across commodity groups
- To streamline data ingestion
- 3D exploration models:
- The current MRR describe requirement potential changes can be considered
- Reporting beyond legislation:
- Not mandatory yet, but changes will be made to Regs & Policy
- Head of Power to make changes exists in MRA
- Outcomes based exploration
- Matter to be discussed with Coal & Mineral Hubs as to how to capture supporting data
- Resource and Reserve data
- Competent person issue
- Should not require polygons



# Confidentiality - Problem statement

#### Loss of opportunity and benefit

• Current reporting and associated confidentiality provisions relating to *Mineral Resources Act* tenures makes data unavailable or so long delayed as to be of little use.

#### What do we need to do?

- Remove or lower barriers to new entrants obtaining information
- Improve productivity, efficiency, efficacy and success of exploration companies

#### **Broader impacts**

- Environmental and community/non technical risk
  - Inability to locate and determine status (open, suspended, plugged etc) of legacy holes
- Runs counter to the objectives of the MRA to "<u>encourage and facilitate prospecting and exploring for and mining of minerals</u>"

## Confidentiality - Accessibility

What do we need to do to improve it?

#### Major issue: Address confidentiality restrictions

- A large amount of data held by GSQ is not publicly available
- Confidentiality restrictions are a major limiting factor
- Lack of data is a limiting factor in enabling industry exploration success
- Contrary to contemporary approaches at national and state level – Open vs Closed data





## Confidentiality – current state



#### Petroleum & Gas Act

- Exploration
  - 2 year confidentiality term for exploration & appraisal wells, seismic etc
- Production
  - 5 year confidentiality for development wells
  - 6-month confidentiality period for bi-annual reporting of reserves and production

#### Mineral Resources Act

- Exploration
  - o Nil

- Production
  - o Nil

Policy position has been for MRA confidentiality to run life of tenure

## Confidentiality – change



## Mineral Resources Act amended in Oct 2018

New provision inserted – *s382* 

Gives power to establish confidentiality and data release measures

#### Part 6 Releasing required information

#### 382 Public release of required information

- (1) A holder of a mining tenement is taken to authorise the chief executive to do the following in relation to required information for the mining tenement after the end of any confidentiality period prescribed by regulation—
  - (a) publish, in the way prescribed by regulation, the required information for public use;
  - (b) on payment of a fee prescribed by regulation, make the required information available to any person.
- (2) A confidentiality period prescribed under subsection (1) does not apply if the required information is about an authorised activity carried out in an area that is no longer in the area of the mining tenement.

#### Example—

The required information is a seismic survey carried out on particular land in the area of an exploration permit. Subsection (1) does not apply if all of that land is reduced from the area of the permit.

(3) The authorisation is not affected by the ending of the mining tenement.

## Confidentiality – updated proposal

- Defined confidentiality periods remain a key issue and consultation is still underway
- Proposal:
  - Exploration tenure 5 years
  - Production and retention tenure 2 years
  - Production and reserve statistics no change
- Legacy data that is 5+ years old would become open file
  - Proposed ~ Jan 2021



Data Availability and Use

Productivity Commission
Draft Report
Overview & Draft Recommendations

Department of Science, Information Technology and Innovation

#### Queensland Government Open Data Policy Statement

Data is increasingly vital to solving real world problems. The Queensland Government is committed to releasing data and allowing it to be freely used, reused and redistributed by anyone, anytime, and anywhere. Open data can bring a number of benefits to Queensland, including to:

- foster transparent, accountable, efficient, responsive and effective government
- support the design, delivery and assessment of better services for citizens and businesses
- · improve the evidence-base for policy and programs
- · provide major opportunities for innovation and underpin growth of the digital economy

The Queensland Government is committed to building a trusted data ecosystem that makes important data open for anyone to access, use and share. Open data is non-sensitive data that is freely available, easily discovered and accessed, published in ways and with licences that allow easy reuse.

#### 1 Principles

The Queensland Government recognises the importance of effectively managing the release of government data to optimise the use and reuse of open data for the benefit of the Queensland people. The Queensland Government commits to following the International Open Data Charter¹ principles:

- Open by Default
- 2. Timely and Comprehensive
- Accessible and Usable
- Comparable and Interoperable
- 5. For Improved Governance and Citizen Engagement
- 6. For Inclusive Development and Innovation

#### 2 Open Data Policy Statement

The Queensland Government holds large amounts of data that will be made open. Our objectives in publishing open data are to:

- Stimulate economic activity and innovation by making government data available for commercial reuse.
- Improve public services by using and sharing government data to support evidence-based policy and program design

October 2016

## Update to GSQ Geoscience Systems

Matthew Greenwood Regional Compilations Manager



## Updates to GSQ systems



• QDEX Data Upgrade

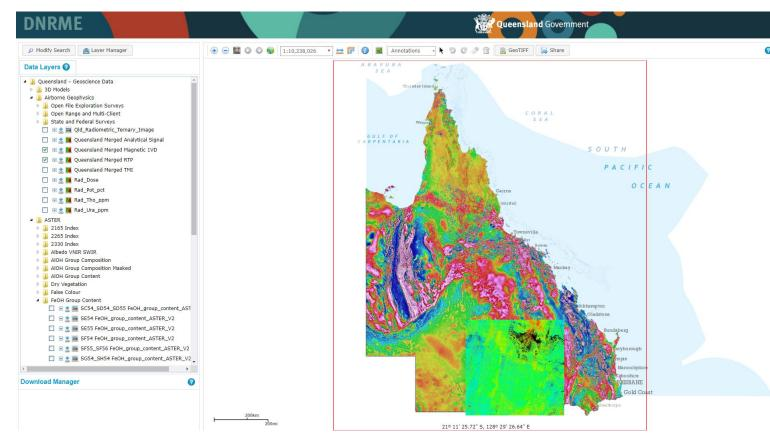
GeoResGlobe replacement to Mines Online Maps

• GDMP Data Lake pilot

#### QDEX Data



- Airborne and ground geophysics
- Hymap and ASTER data
- Geochemistry
- Seismic
- Wireline logs
- Geological mapping
- Large data from reports
- 3D Models

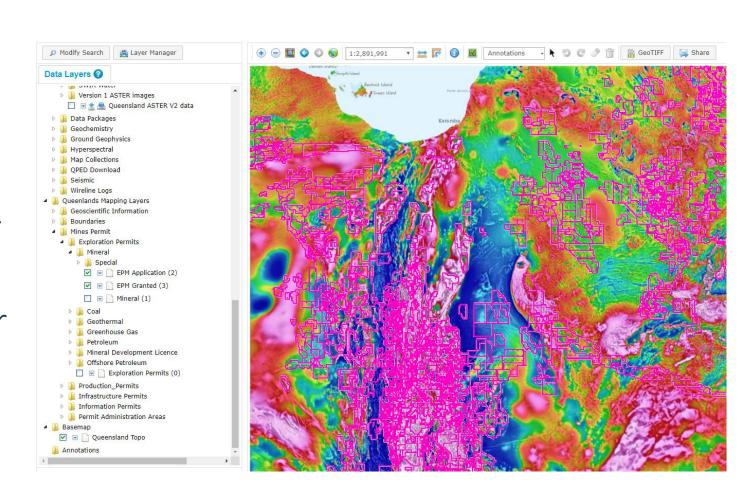


http://qdexdata.dnrme.qld.gov.au

#### Updates to QDEX Data



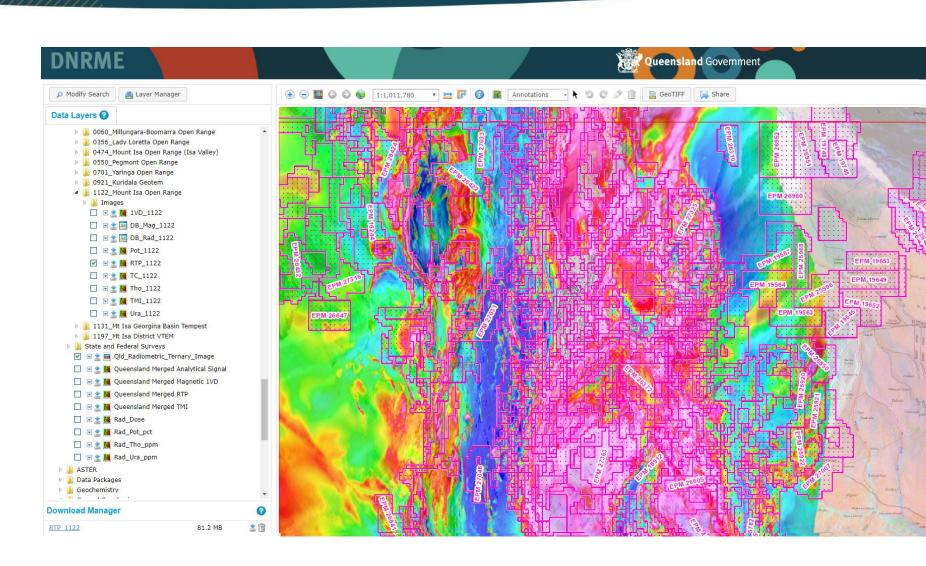
- Updated DAP software and backend database version
- AOI/query selection screen to reduce results
- Spatial layers from WMS/WFS or import shapefile
- Share maps as preloaded links or images
- Simple GIS tools (Transparency / annotations)



## Updates to QDEX Data



- Define AOI/Search
- Add data layers and spatial features
- Select download options
- Object packaged and presents for download



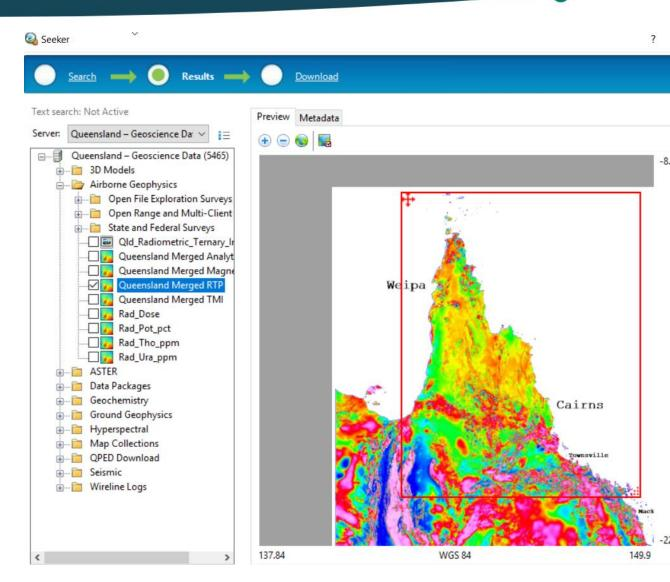
#### Seeker Tool



 Allows direct access to QDEX Data DAP via GIS and import data objects directly into GIS project

 Plug in to <u>ArcGIS</u> and <u>MapInfo</u>, native in Oasis Montaj and free Oasis Montaj viewer.

 DAP address (new) <u>http://qdexdata.dnrme.qld.gov.au</u>



## Seeker Demo



## MinesOnlineMaps is being replaced



- Why? MinesOnline Maps is running on old technology
- only runs on the Internet Explorer 11 browser and uses Silverlight
- Introducing GeoResGlobe the new mines spatial viewer



#### GeoResGlobe

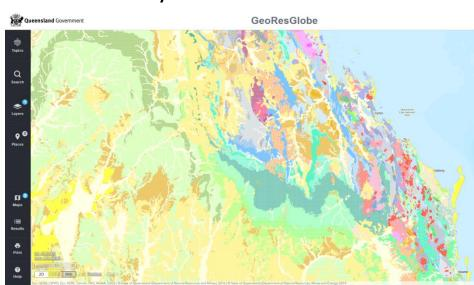
- 000
- Combines the best functionality of MinesOnlineMaps (MOMaps) with new features from the QLD Globe
- Aligns with the Queensland Globe user experience
- Web-based application that runs on desktops and tablets Chrome, Edge and Safari recommended

• First release – available now - includes most commonly used

features of MOMaps

Additional functions in Release 2

Release 2 available soon



#### **Key Dates**



• Initial Release – July 2019 – so available *now*:

https://georesglobe.information.qld.gov.au

- Release 2 Early October 2019
- Switch off MinesOnlineMaps planning end of October 2019
- Training if sufficient numbers can train in Mt Isa, otherwise will adopt a train the trainer approach with nominated Mt Isa staff member (October).

#### Highlights



- Larger Map
- Improved Print functionality
- Ability to limit the Legend to map extent on screen and in Print
- New Search options
- Detachable Results table
- Direct links to Resource Authority Report
- Improved Advanced Intersect Tool
- 3D and 360 mode
- Past Imagery tool
- **Timeline** for Historic Permits
- Easily save and share maps for online and offline use
- Greater control over the configuration of Topics and Layers



## GeoResGlobe Video

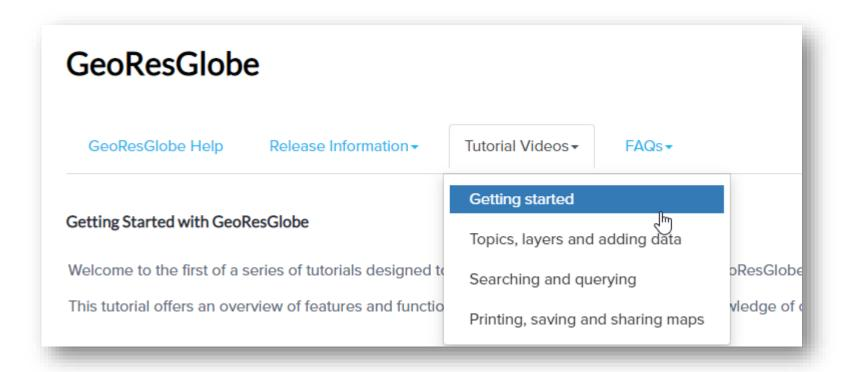


https://youtu.be/1hoWq1MYuvU

## Help and support

000

- Video tutorials are available in the Help and also FAQs
- Please email opendata@dnrme.qld.gov.au if you need support



## GeoResGlobe URL



#### https://georesglobe.information.qld.gov.au/



## Geoscience Data Modernisation Project

#### Current state

 The availability, quality, discoverability and usability of geoscience data held in government data repositories is not adequate to enable industry exploration success.

#### • Future state

 The geoscience data ecosystem in Queensland – the technology, systems, processes and capability – is optimized to enable the full value of data to drive exploration success - measured in terms of discovery rate, efficacy and efficiency.

## Data-Driven Exploration



DATA INPUT



GEOSCIENCE DATA
REPORTING
GUIDELINES



DATA CURATION



GEOSCIENCE DATA
MODERNISATION
PROJECT



VALUE-ADD



ANALYTICS INSIGHTS INTELLIGENCE



INDUSTRY ENABLEMENT



SKILLS COLLABORATION CAPACITY



Effective and efficient use of knowledge to enable industry success (discovery, cost, time, resources, waste)





Find insights in data

Interact with the data via spatial, textual, graph, 3D

Optimise, enhance, cleanse & curate data

Index all digital & physical data

Store every piece of data as an object

DATA VISUALISATION

DATA ANALYTICS

DATA PROCESSING

DATA CATALOGUE

DATA OBJECT STORE

MACHINE LEARNING

DATA ACCESS

AI that learns from data, and identifies patterns & insights

Human, computer & cloud data access

## Data Catalogue Concepts



#### DATA CATALOGUE

A single catalogue of all data – digital, physical, federated

#### STANDARDISED DATA SCHEMAS

- A DCAT2 master schema to describe all data objects
- Extensible geoscience data schemas
- Schema validations

## CONTROLLED VOCABULARIES

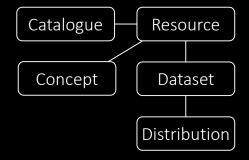
- A standard way to describe objects & their relationships
- Covers reference data, lookup lists, master data
- Preferred and variant terms

## PERSISTENT IDENTIFIERS

- Globally unique identifiers
- Auto-provisioned e.g. IGSN for samples
- Alternate identifiers for historical data identities

#### LINKED DATA

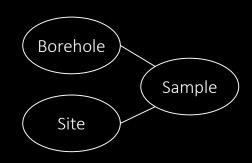
- Connects related data that wasn't previously linked
- Subject-predicate-object
- Human and machinereadable



Vocabulary: Rock Types

- igneous
  - Adakite
  - Alkali feldspar granite
  - Basalt
    - **■** 'A'a
    - Pahoehoe

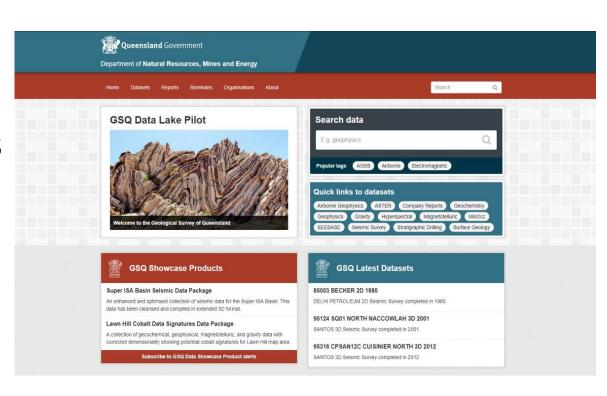
//pid.geoscience.gov.au/sample/QG123

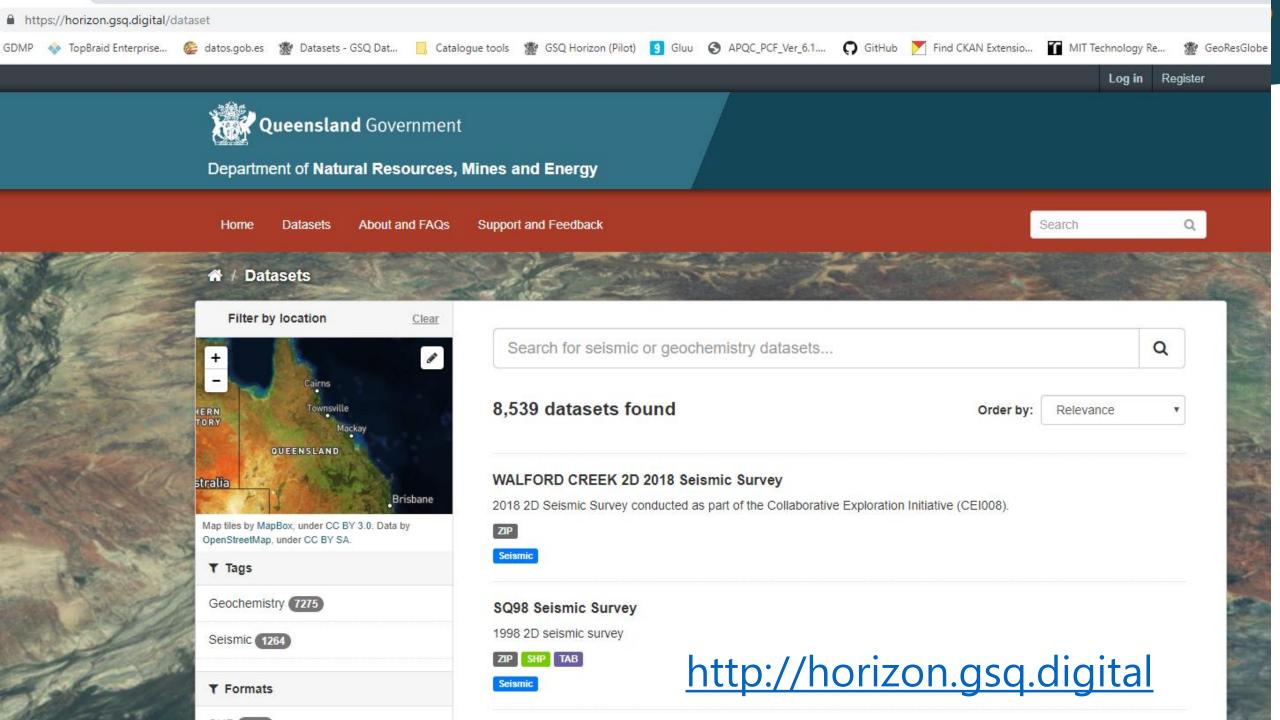


#### GDMP Pilot



- GDMP industry pilot was released June 30<sup>th</sup>.
- Focussed on seismic and geochemistry data
  - 800+ seismic surveys (2D and 3D exploration data)
  - Complete geochemistry database
- 12Tb archive
- 5+Tb downloaded in the last 6 weeks





## **Discussion**

# **Upcoming Events - Brisbane**

Digging Deeper Technical: 5th Dec 2019 Digging Deeper Futures: Feb 2020

Drinks & Dinner: Isa Hotel from 6pm